
Nassau County Planning Commission Municipal Zoning Referral Process



Referral Turnaround

Staff presents referral to NCPC.

NCPC recommendation:

LOCAL DETERMINATION

MODIFICATION

DENIAL

Municipality refers zoning/planning application to NCPC Staff







30 Days

Staff reviews application and schedules on next available NCPC meeting

Staff prepares resolution and forwards to municipality

[within 2 days of NCPC Hearing]

Typical Zoning Referral Calendar

Nassau County Planning



Zoning Agenda September 12, 2013

					ОСР	tember 12, 2	010
AGENDA ITEM	MAJ./MIN. SUB. (*)	DATE REC.	NCPC NO.	APPLICANT	AREA	SECTION	
01		8/7/2013	87113	VDI Land Group	TH Nr. Westbury	45	545
02		8/7/2013	87213	Beechwood Atlantic Ave., LLC	TH Nr. East Rockaway/Village of East Rockaway	43	55
03		8/23/2013	823113	BK at Seaford, LLC	TH Seaford	57	254
04		8/23/2013	823213	Stop and Shop	TH Merrick	56	157
05	* (major)	8/23/2013	8234113	Country Developers, LLC	TOB Glen Head	20	F
06	*	8/23/2013	823513	Kondabolu	TOB Hicksville	11	287
07	*	8/23/2013	823613	GVG Devt., LLC	TOB Massapequa	53	27
08		8/24/2013	824213	Board of Trustees	Roslyn		Ħ
09		8/27/2013	827113	Town Board	Town of Hempstead		
10		8/24/2013	823713	NJB Properties	TH Baldwin	54	33
11		8/29/2013	829113	Bolla Operating /LI Haddington Comp	Old Westbury	9	601
12		9/4/2013	94113	We're Associates	Lake Success	8	G

Variance; REZ—Rezone; SE-Special Exception; CU-Conditional Use; SU-Special Use; SP-Special Permit; I Ordinance; Sub.-Subdivision; *- major or minor subdivision w/NCPC jurisdiction; Mod.R.C.— Modificat

Types of Actions Subject to Referral:

- Site Plan Applications
- Rezoning Applications
 - Text Amendments
 - Map Amendments
- Variance Applications
- Special Use / Exception Permits
- Comprehensive Plans
- Moratoria
- Subdivision (Village / City)

ZONING REFERRAL FORM NASSAU COUNTY PLANNING COMMISSION

Date Forwarded: Application or Case No.	August 28, 2013 Bolla Operating L.I. Haddington Company, LLC Corp.
Date of hearing: Forwarded By:	d/b/a Kings Jericho Station September 16, 2013 Kenneth Callahan
	npike
Street Address of Property _ Within Jurisdiction: X Not	
County Land and Tax Map: S	
This is a request to:	1/17/13
Change of Zone Amend Building Zone Ordin. Grant a Variance Grant Special Exception/Spe Site Plan Review X	ance
d/b/a Kings Jericho Permit, Sign Permi on the Land and Ta	a Operating L.I. Haddington Company, LLC Corp. Station - Request for Special Exception Use t and Site Plan Approval. The premises are shown x Map of the County of Nassau as Section 9, Blocown as 3 Jericho Turnpike.
The Following Items Are Re- -Site Plan -Area Map	quired:
N/A -Chain of Title Where N/A -Environmental Assess N/A -Draft Environmental N/A -Environmental Impac	t Statement
N/A -Resolution Completin actions and Type I Ac Disclosure of Affidav	
Nassau County Planning Cor	nmission Comments:

Sample Referral

Cover Sheet

Appendix C

State Environmental Quality Review

SHORT ENVIRONMENTAL ASSESSMENT FORM For UNLISTED ACTIONS Only

PART I - PROJECT INFORMATION (To be completed by A	pplicant or Project Sponsor)
1. APPLICANT/SPONSOR	2. PROJECT NAME
3. PROJECT LOCATION:	
Municipality	County
4. PRECISE LOCATION (Street address and road intersections, prominent	landmarks, etc., or provide map)
5. PROPOSED ACTION IS: New Expansion Modification/alteration	on
6. DESCRIBE PROJECT BRIEFLY:	
7. AMOUNT OF LAND AFFECTED: Initially acres Ultimately	acres
WILL PROPOSED ACTION COMPLY WITH EXISTING ZONING OR OT Yes No If No, describe briefly	HER EXISTING LAND USE RESTRICTIONS?
WHAT IS PRESENT LAND USE IN VICINITY OF PROJECT? Residential Industrial Commercial Describe:	Agriculture Park/Forest/Open Space Other
DOES ACTION INVOLVE A PERMIT APPROVAL, OR FUNDING, NO (FEDERAL, STATE OR LOCAL)? Yes No If Yes, list agency(s) name and permits a second or seco	OW OR ULTIMATELY FROM ANY OTHER GOVERNMENTAL AGENCY mit/approvals:
DOES ANY ASPECT OF THE ACTION HAVE A CURRENTLY VALID Yes No If Yes, list agency(s) name and per	
12. AS A RESULT OF PROPOSED ACTION WILL EXISTING PERMIT/A	PPROVAL REQUIRE MODIFICATION?
I CERTIFY THAT THE INFORMATION PROVIDED A Applicant/sponsor name:	BOVE IS TRUE TO THE BEST OF MY KNOWLEDGE Date:
Signature:	

If the action is in the Coastal Area, and you are a state agency, complete the Coastal Assessment Form before proceeding with this assessment


OVER

Reset

Sample Referral

*** County may be <u>Involved</u>
<u>Agency</u> under SEQRA and has
commented as part of the
coordinated review process.

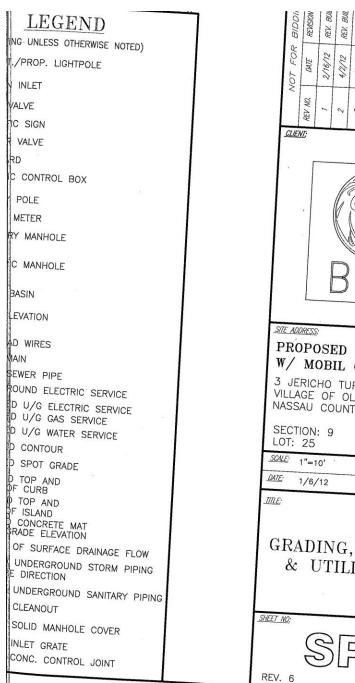
SEQRA Documentation




1	10	Ó	1	37	5	12/2	7	2	1	ı				
	T FC		2	4.	3	12	4,	1	-	-				
	NOT	REV NO.	1	2	3	4	5	9						
	CLIE	NT:												
								_	1.17		7	\$50		
.D							P	N. S.			3			
Ē														
												200		
AIL	Bolla													
	PROPOSED BOLLA MARKET W/ MOBIL GAS STATION 3 JERICHO TURNPIKE, (A.K.A. 300 JERICHO TPKE.) VILLAGE OF OLD WESTBURY,													
	NASSAU COUNTY, NY SECTION: 9 BLOCK: 601 LOT: 25 S.D.: 2													
	SCALE: 1"=10'							HPE #: SING11-08						
	DAT	DATE: 1/6/12						DWG #: SING11-08_SP_6a						
11	<u>IIII.</u>	E	,	SI	Τ.	E	F	PΙ	A	N				
	SHE	ET NO	2:					-			-	-		
	R	EV.	6		5		3)	1		0	F 6	S	
_			- 00000				_					_		

Sample Referral

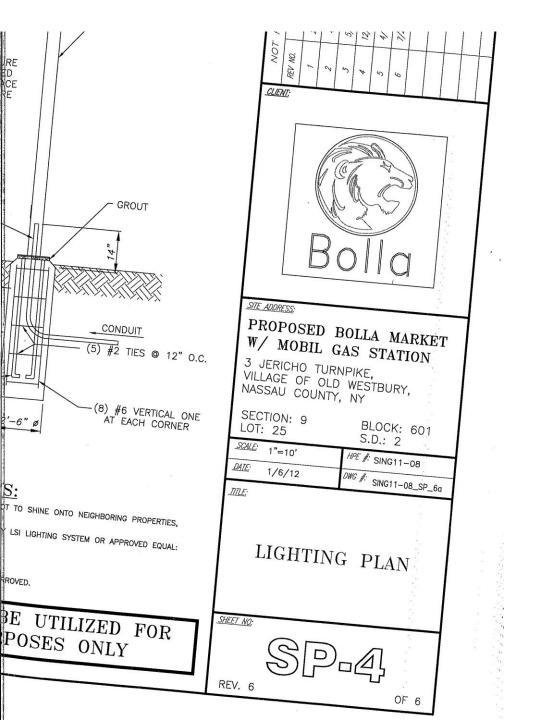
Site Plan





Sample Referral

Grading & Drainage Plan / Utility Plan



Sample Referral

Lighting Plan

Streamlining Zoning Referrals

Nassau County Planning Commission Website:

http://www.nassaucountyny.gov/agencies/Planning/index.html

Guidelines for Streamlining Zoning Referrals

- Certain Zoning Code Revisions fee schedule, enforcement
- Minor non-residential renovations of less than 1,500sf
- Site Plans for residential lots
- Exterior Renovations
- Fence variances
- Sign variances
- Telecommunication antennas mounted on buildings and water towers

Agreement to Streamline Certain Zoning Referrals to Nassau County

 Sign and return to Martin Katz, Nassau County Planning Commission via email: <u>mkatz@nassaucountyny.gov</u>

Streamlining Zoning Referrals

Executed Streamlining Agreements (22)

- Baxter Estates
- Bayville
- East Hills
- Great Neck
- Great Neck Estates
- Great Neck Plaza
- Hewlett Bay Park
- Kensington
- Kings Point
- Lawrence
- Lynbrook

- North Hills
- Plandome Heights
- Port Washington North
- Rockville Centre
- Roslyn Estates
- Roslyn Harbor
- Saddle Rock
- Sea Cliff
- Thomaston
- Williston Park
- Woodsburgh