
LAURA CURRAN NASSAU COUNTY EXECUTIVE



#### KENNETH G. ARNOLD, P.E.

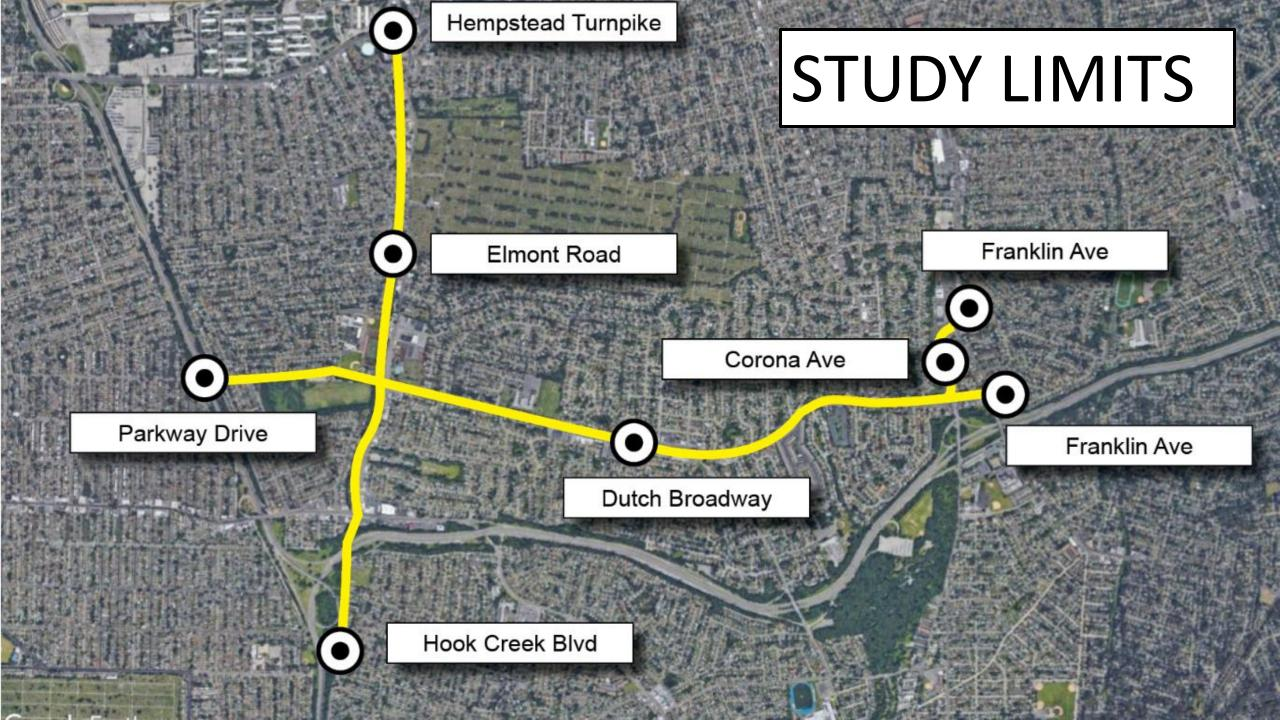
COMMISSIONER

## NASSAU COUNTY DEPARTMENT OF PUBLIC WORKS ELMONT TRAFFIC SAFETY EVALUATION



### **AGENDA**

- INTRODUCTION
- DATA COLLECTION AND ANALYSIS
- FIELD OBSERVATIONS
- POTENTIAL IMPROVEMENTS
- NEXT STEPS
- QUESTIONS



## DATA COLLECTION AND ANALYSIS

- AUTOMATED TRAFFIC RECORDER COUNTS (ATR)
- TURNING MOVEMENT COUNTS
- FIELD OBSERVATIONS
- SPOT SPEED STUDIES
- CRASH ANALYSIS
- TRAFFIC CAPACITY ANALYSIS



# AUTOMATED TRAFFIC RECORDER COUNTS

#### Elmont Road:

- 1. Oliver Avenue and Stuart Avenue
- 2. Freeman Avenue and Dutch Broadway
- 3. Post Office @ 260 Elmont Road

#### **Dutch Broadway:**

- 4. 238th Street and Astor Street
- 5. Diamond Street and Keegan Street
- 6. Connie Lane and Lawrence Street

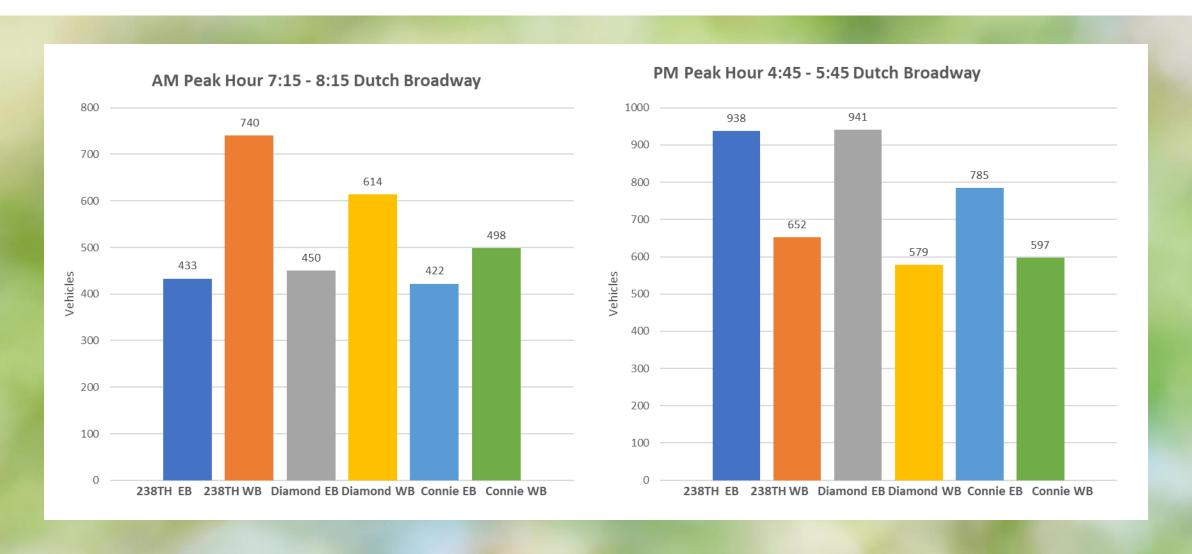
#### Corona Avenue:

7. Agnes Court and Woodcliff Drive

## AM AND PM PEAK HOUR VOLUMES ELMONT ROAD



## AM AND PM PEAK HOUR VOLUMES DUTCH BROADWAY



#### **TURNING MOVEMENT COUNTS**

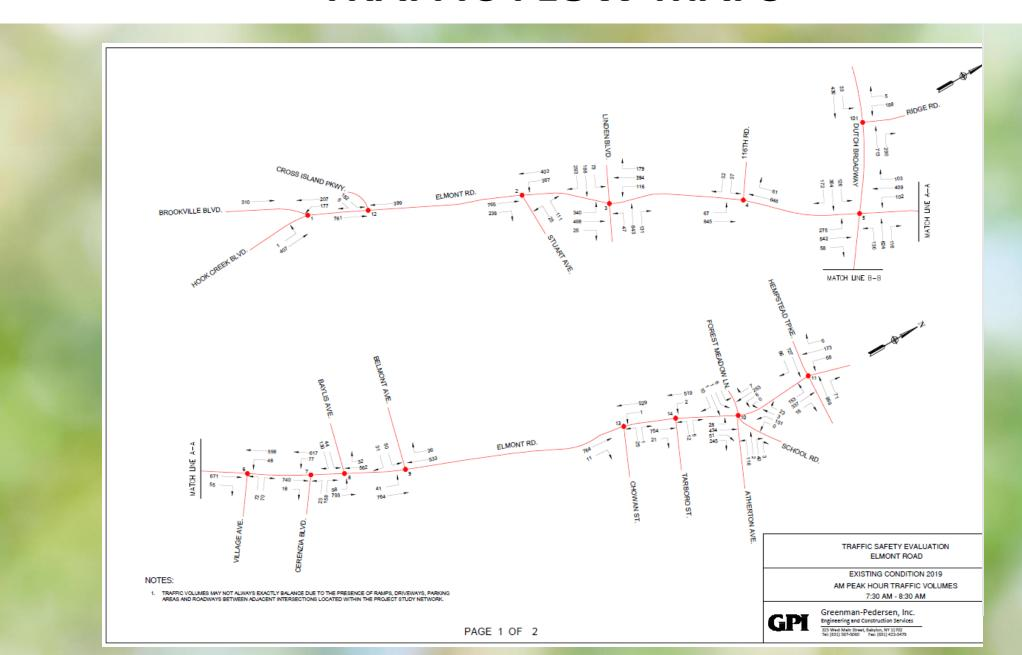


- MIOVISION CAMERAS UTILIZED FOR TRAFFIC COUNTS
- DUTCH BROADWAY 14 SIGNALIZED INTERSECTIONS 3 UNSIGNALIZED
- ELMONT ROAD 11 SIGNALIZED INTERSECTIONS 3
   UNSIGNALIZED
- CORONA AVENUE 1 SIGNALIZED INTERSECTION
- TOTAL OF 32 INTERSECTIONS COUNTED

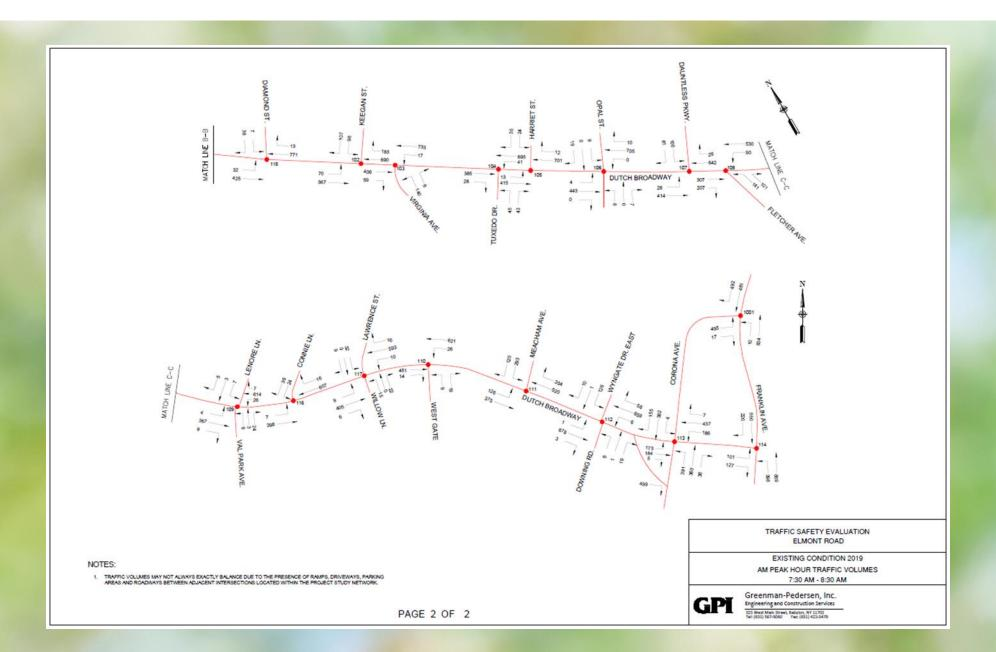
PEAK HOUR COUNTS
WEEKDAYS 7 – 9 AM and 2 – 6 PM
SATURDAY 12 – 2 PM
SUNDAY FOR CHURCH
FRIDAY FOR MOSQUE



#### TRAFFIC FLOW MAPS



#### **TRAFFIC FLOW MAPS**



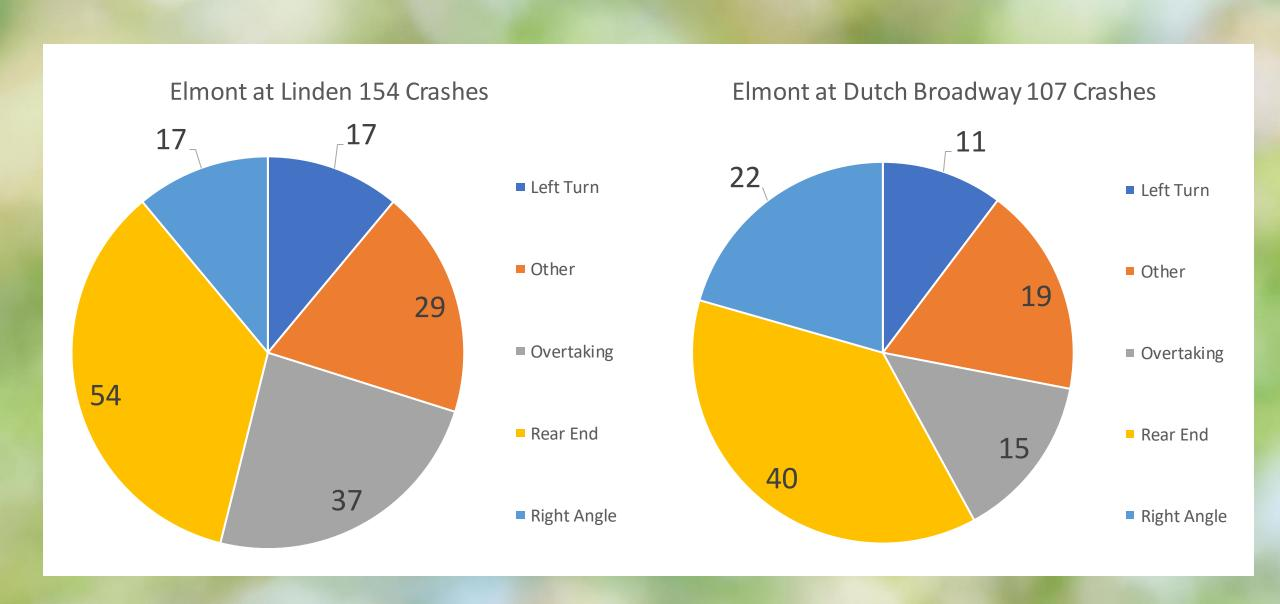


### **SPEED STUDIES**

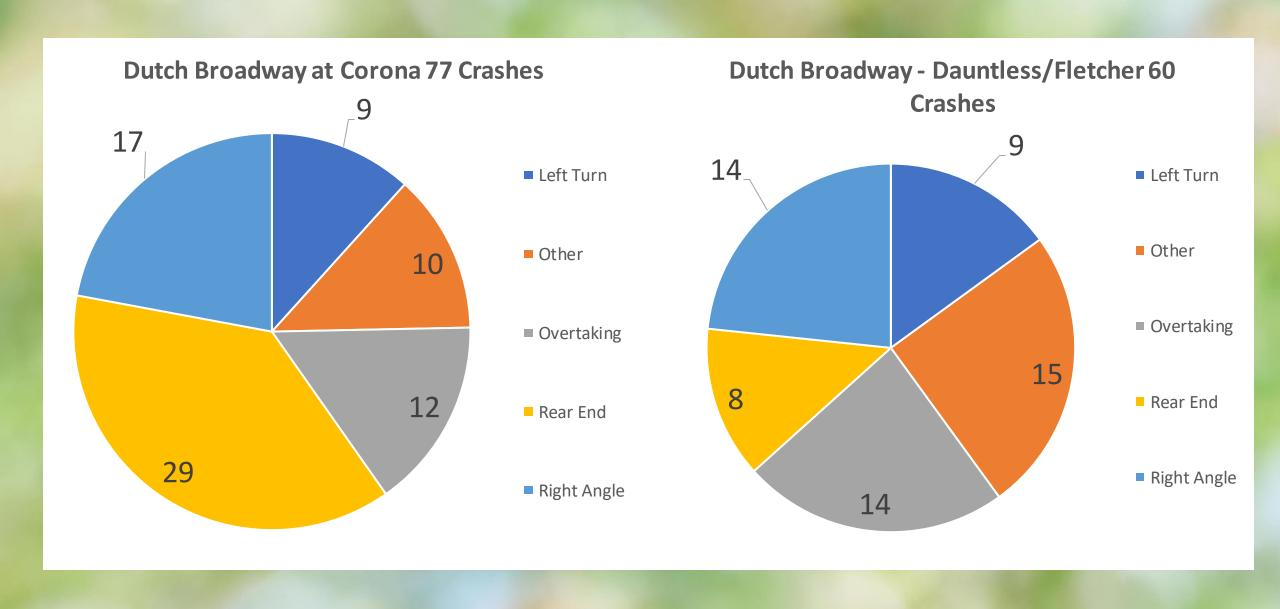
Speed Data	
Dutch Broadway	Between 238th Street and Aster Street
Existing Speed Limit	30 mph (EB, WB)
85 <sup>th</sup> Percentile Operating Speed	41.9 mph EB / 42.6 mph WB Radar Spot Speed Study Method*
Dutch Broadway	Between Connie Lane and Lawrence Street
Existing Speed Limit	30 mph (EB, WB)
85 <sup>th</sup> Percentile Operating Speed	41.0 mph EB / 39.7 mph WB Radar Spot Speed Study Method*
Dutch Broadway	Between Diamond Street and Keegan Street
Existing Speed Limit	30 mph (EB, WB)
85 <sup>th</sup> Percentile Operating Speed	43.6 mph EB / 42.5 mph WB Radar Spot Speed Study Method*
Dutch Broadway	Between Kallas Court and Warner Road
Existing Speed Limit	30 mph (EB, WB)
85 <sup>th</sup> Percentile Operating Speed	43.6 mph EB / 41.2 mph WB Radar Spot Speed Study Method*

Speed Data	
Corona Avenue	Between Dutch Broadway and Franklin Ave
Existing Speed Limit	30 mph (NB, SB)
85 <sup>th</sup> Percentile Operating Speed	37.2 mph NB / 39.8 mph SB Radar Spot Speed Study Method*
Elmont Road	Elmont Road at Post Office
Existing Speed Limit	30 mph (NB, SB)
85 <sup>th</sup> Percentile Operating Speed	39.1 mph NB / 39.4 mph SB Radar Spot Speed Study Method*
Elmont Road	Between Dutch Broadway and Village Avenue
Existing Speed Limit	30 mph (NB, SB)
85 <sup>th</sup> Percentile Operating Speed	38.7 mph NB / 39.4 mph SB Radar Spot Speed Study Method*
Elmont Road	Between Oliver and Stuart Avenues
Existing Speed Limit	30 mph (EB, WB)
85 <sup>th</sup> Percentile Operating Speed	42.4 mph NB / 40.6 mph SB Radar Spot Speed Study Method*

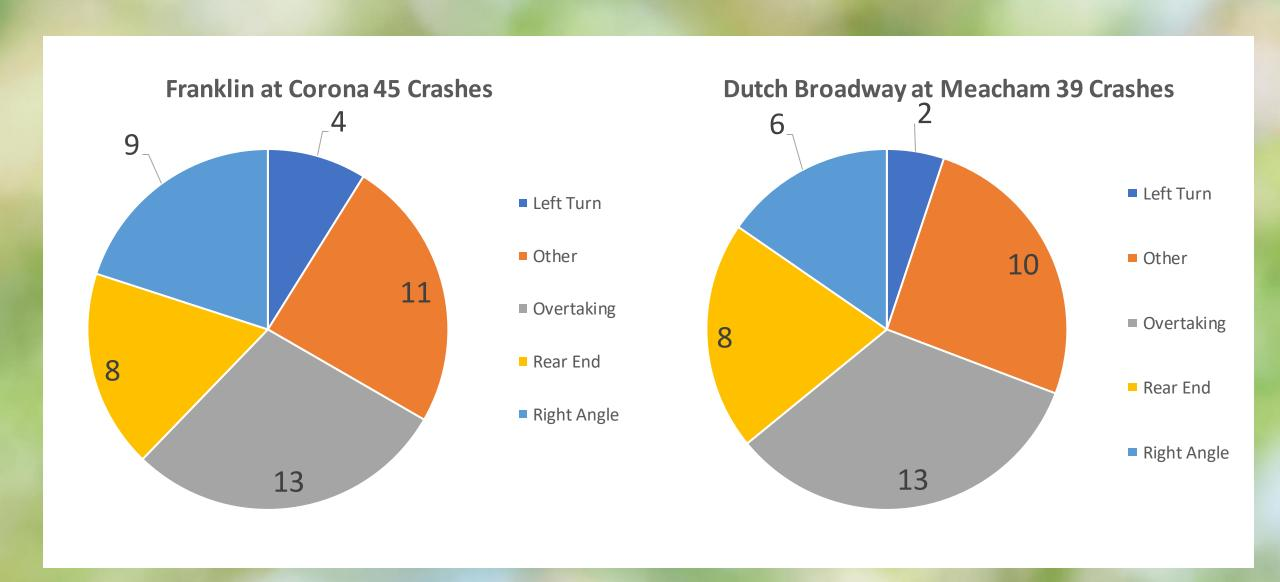
#### **CRASH DATA**



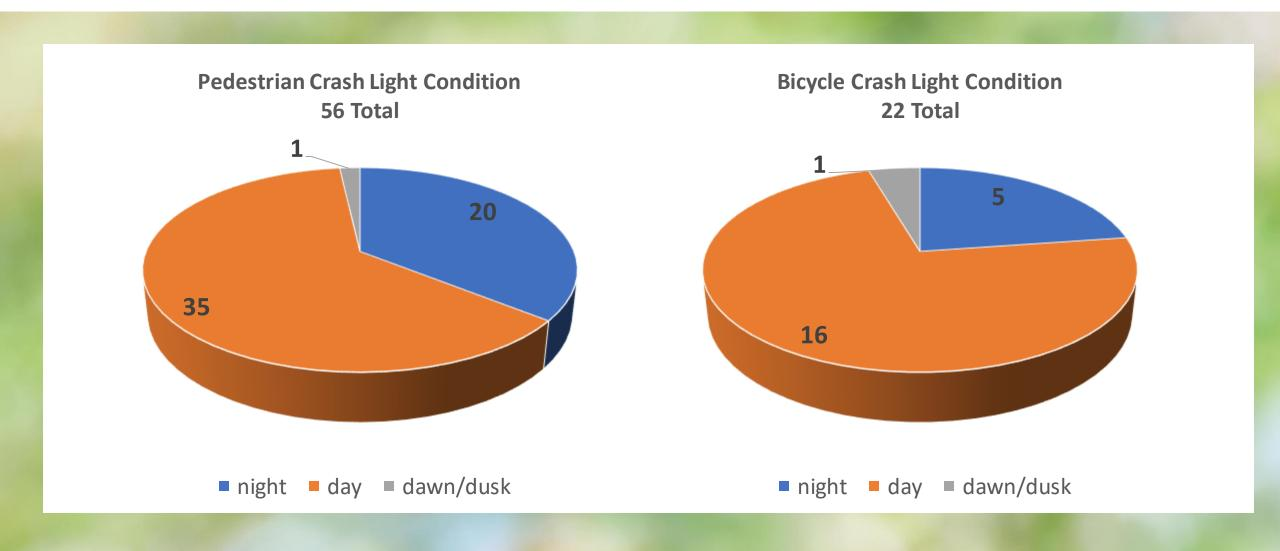
#### **CRASH DATA**



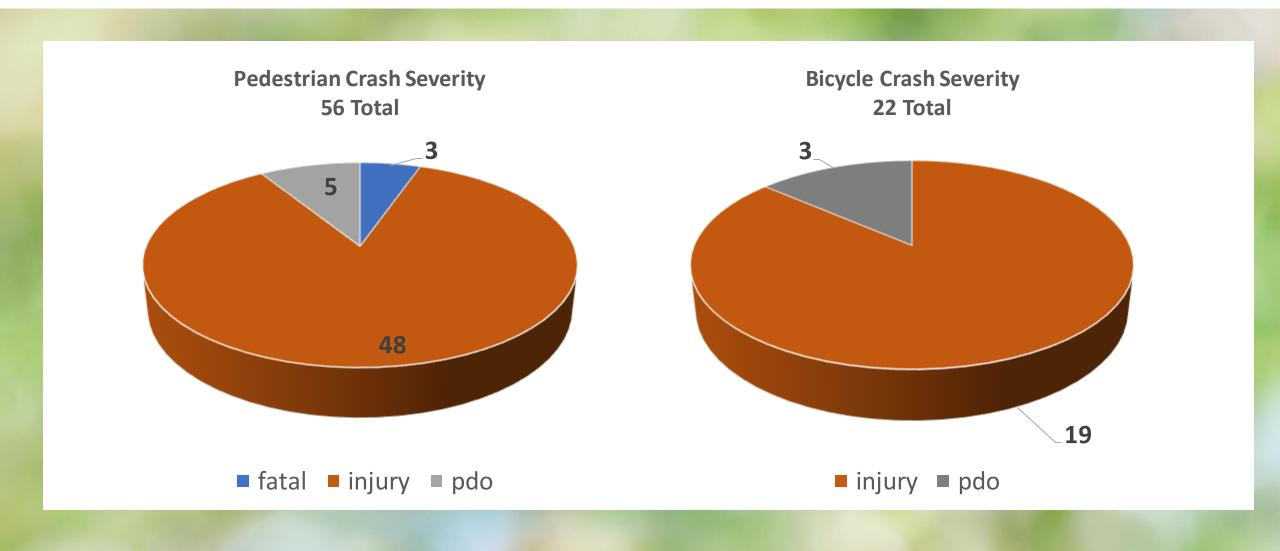
### **CRASH DATA**



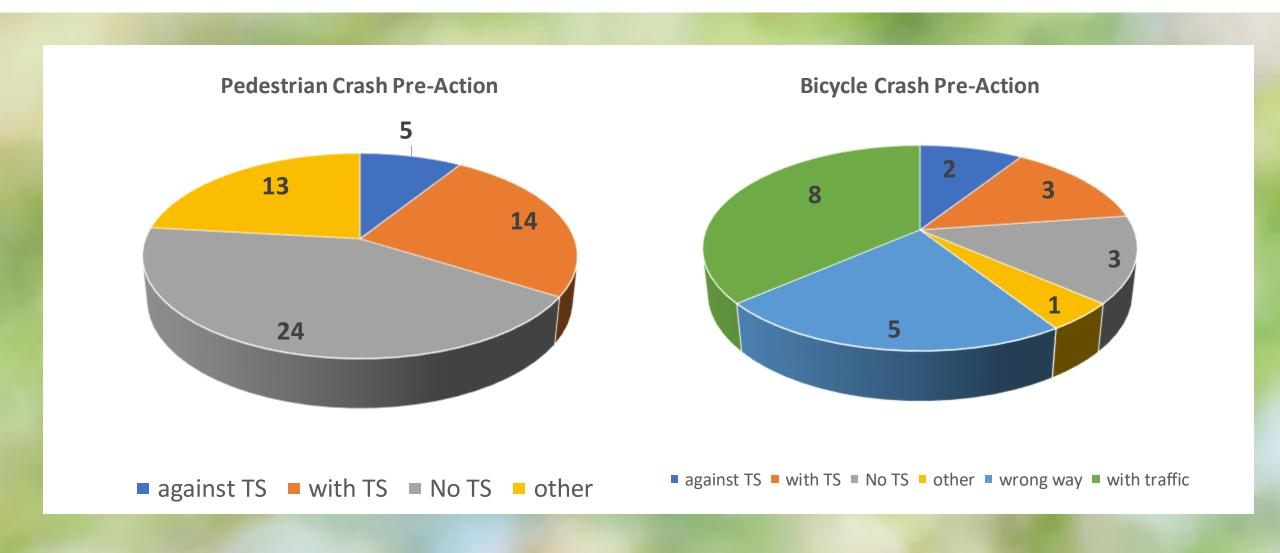
### PEDESTRIAN AND BICYCLE CRASHES LIGHT CONDITION



#### PEDESTRIAN AND BICYCLE CRASHES SEVERITY



## PEDESTRIAN/BICYCLE CRASHES PRE-ACTION

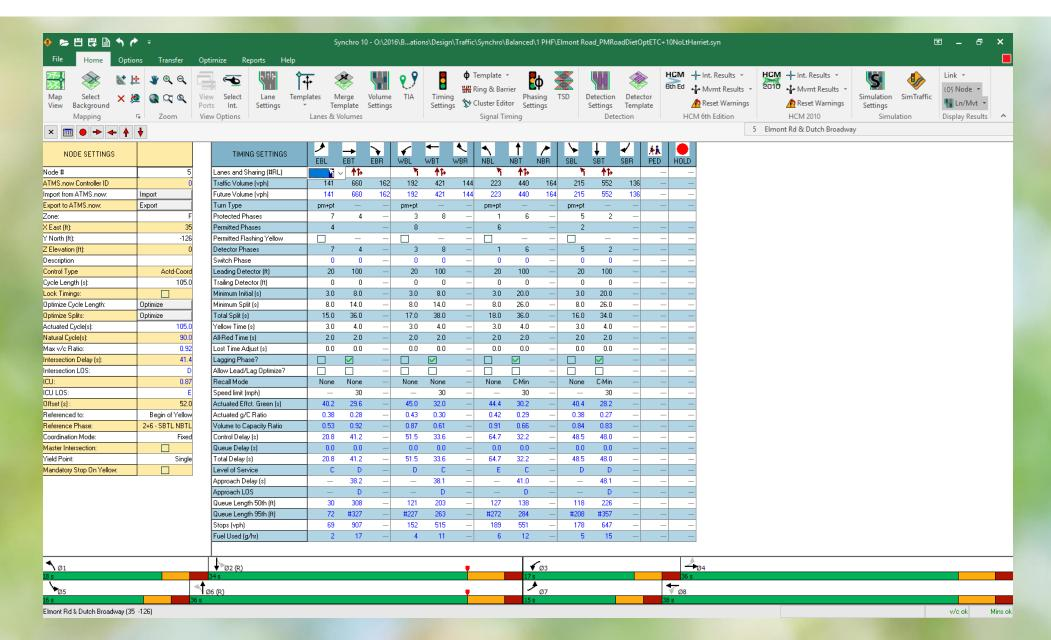


#### **ADA RAMPS AND SIDEWALKS**





#### TRAFFIC ANALYSIS







#### TRAFFIC SIGNAL WARRANT ANALYSIS


- DUTCH BROADWAY AT DIAMOND STREET / GLAFIL STREET
- DUTCH BROADWAT AT CONNIE LANE
- DUTCH BROADWAY AT LAWRENCE STREET/WILLOW LANE
- ELMONT ROAD AT CHOWAN STREET
- ELMONT ROAD AT TARBORO STREET
- ELMONT ROAD AT CROSS ISLAND PARKWAY RAMP

#### PROPOSED RECOMMENDATIONS

- ROAD DIET
- RECTANGULAR RAPID FLASHING BEACONS
- SIDEWALK RECONSTRUCTION
- FEEDBACK DEVICES
- NEW TRAFFIC SIGNALS
- NEW CROSSWALKS
- TRIM LOW HANGING BRANCHES OBSTRUCTING DIRVERS VIEW ENTERING ROADWAY
- ADDITIONAL SPEED LIMIT SIGNS AND WARNING SIGNS
- TRAFFIC SIGNAL MODIFICATIONS INCLUDING LEFT TURN ARROWS, LEADING PEDESTRIAN INTERVALS
- RETIMING OF THE TRAFFIC SIGNALS ON ELMONT ROAD AND DUTCH BROADWAY
- RAISED MEDIAN




#### **EXISTING - ELMONT ROAD NORTH OF DUTCH BROADWAY**

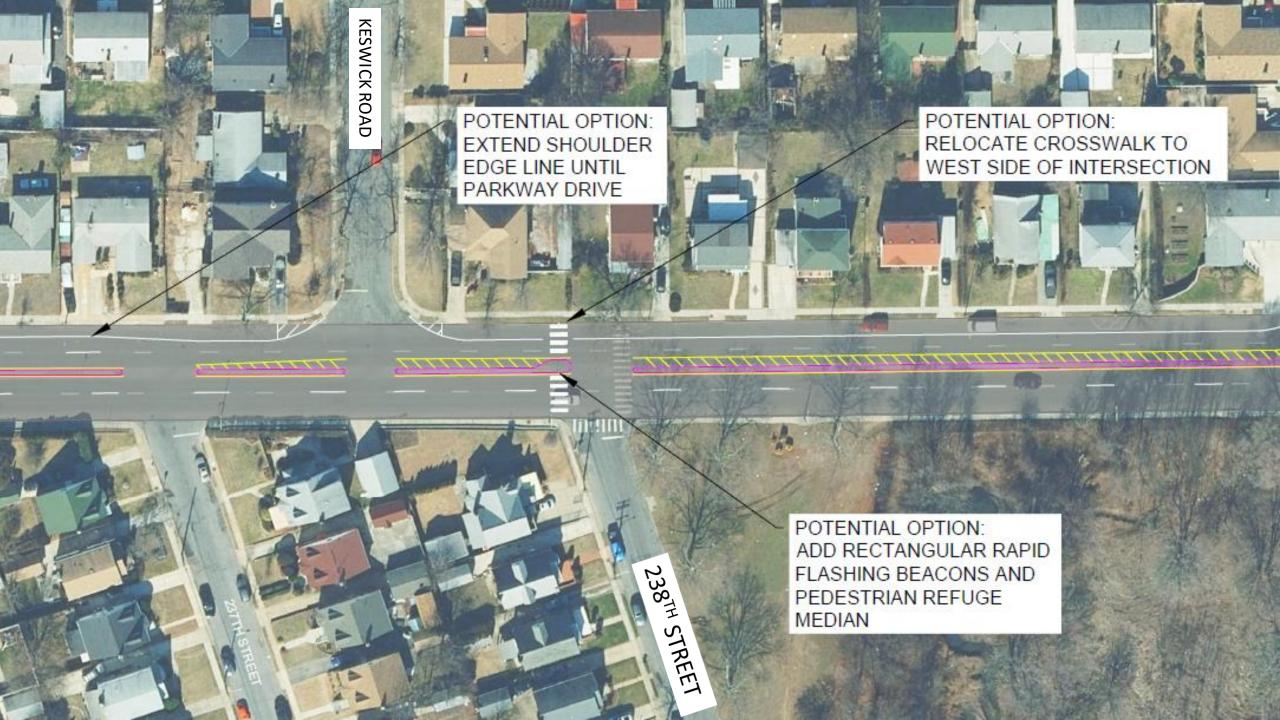




### Looking west on Dutch Broadway at 238<sup>th</sup> Street No Pedestrian Ramp or connection to sidewalk























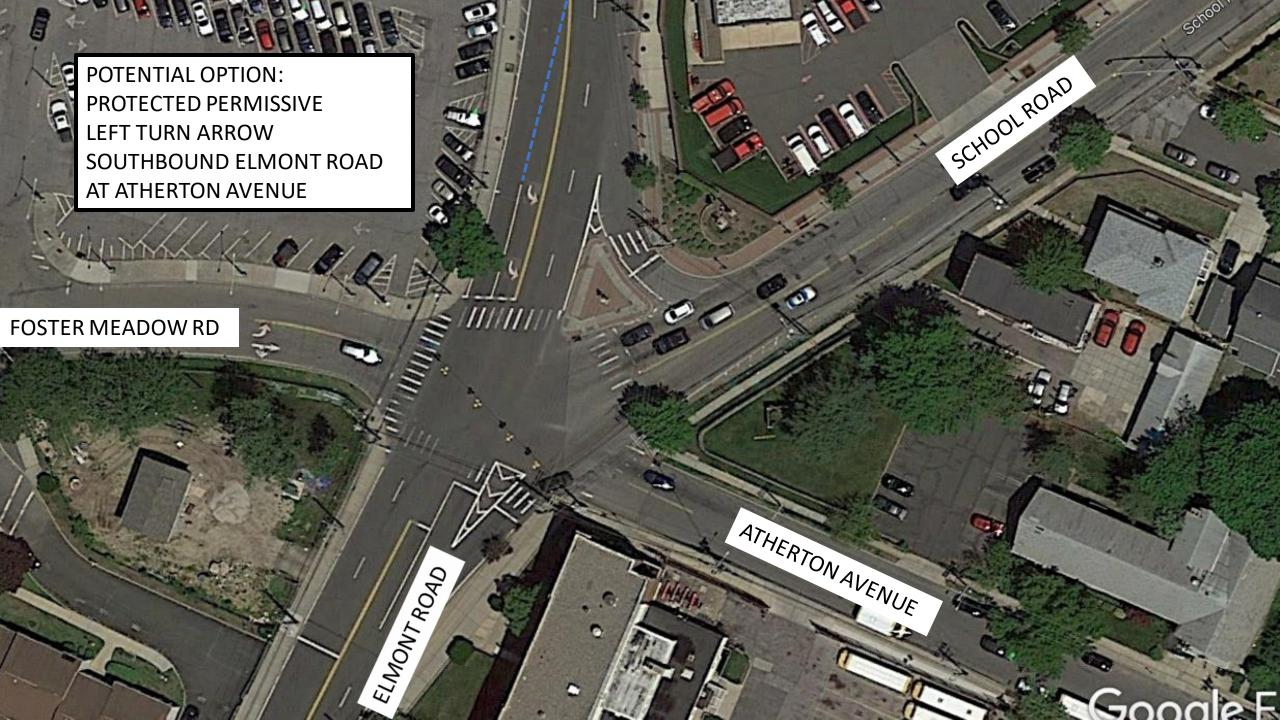












## PAVEMENT MARKING PLANS COMPLETE SET OF POTENTIAL IMPROVEMENTS



POTENTIAL OPTION - DUTCH BROADWAY



**EXISTING CONDITION - DUTCH BROADWAY** 



MATCH LINE - SEE DWG. NO. PMP-12







POTENTIAL OPTION - DUTCH BROADWAY





EXISTING CONDITION - DUTCH BROADWAY











EXISTING CONDITION - DUTCH BROADWAY



POTENTIAL OPTION - DUTCH BROADWAY



**EXISTING CONDITION - DUTCH BROADWAY** 





























## **Next Steps**

- Assess public input
- Prepare final report
- Progress proposals into Design and Construction

## QUESTIONS??